

ARC/TCS-08 Field Catalog





EOL FIELD CATALOG TOOL

In-field tool to ingest and display operational and preliminary research products and project documentation for making real-time decisions and evaluating project progress

- Daily Mission Reports
- Operations Summary
- Facility Status Reports
- Data Analysis Products
- GIS-based display
- Preliminary Data Sharing
- Authoring Tools
- Web-based access



Deep Convective Clouds & Chemistry Test Flights



May 2011

Daily Reports

Radar Products

Model/Forecast Products

Missions

Tools & Links

Data Access

Help?

Boulder, CO: Thur, Feb 16, 4:30 PM

Norman, OK: Thur, Feb 16, 5:30 PM

Huntsville, AL: Thur, Feb 16, 5:30 PM

UTC:

Thur, Feb 16, 10:30 PM

Current Reports:

Operations Plan of the Day

GV Status

Weather Discussion



Catalog Earth Tool



Mission Coordinator Display

Way Point Calculator

IRC Chat instant access



Help Documentation

need password? gstoss at ucar.edu

Latest Radar



Latest CHILL radar

Additional Imagery

Latest 4 hours GOES-13 Visible Latest 4 hours G-13 IR Latest 2 hours G-13 Ch3 Water Vapor

> DC-3 flight tests have concluded

General Information:

DC3 Tilmes Home Page

DC3 Data Management

Teleconference Access Number:

1-866-740-1260 (US toll free) Access Code: 4978380

> **RAF Status Message** (303) 497-1040

Colorado Domain





University Corporation for Atmospheric Research PO Box 3000 Boulder CO 80307 USA

The Field Catalog is a Communications Tool . . .



TPARC_2008 Operations Plan of the Day

Date of report(UTC): 2008/09/23 23:50

Author of report: Dick Dirks Submitted at: 2008/09/24 00:37 Revised at(UTC): 2008/09/24 19:33

Operations Summary:

The P-3,C-130 and Falcon are all down today.

The C-130 is scheduled to fly tomorrow, 25 September (Guam, Japan

The P-3 is scheduled to fly tomorrow, 25 September. The Falcon is not scheduled to fly tomorrow.

Flight schedules for C-130 and P-3 shown below.

Schedule for C-130 in the next 24 hours;

Event	UTC				Gua	am LT		1	ARY LT
Flt Plan	1200UTC	24	Sep	2200	25	Sep	0500	24	Sep
Go/no go	1300UTC	24	Sep	2300	25	Sep	0600	24	Sep
Science Brf	/								
Crew alert	1300UTC	24	Sep	2300	25	Sep	0600	24	Sep
Crew brief	1400UTC	24	Sep	0000	25	Sep	0700	24	Sep
C-130 T/O	1700UTC	24	Sep	0300	25	Sep	1000	24	Sep
C130 land	0000UTC	25	Sep	1000	25	Sep	1700	24	Sep
Debrief	0100UTC	25	Sep	1100	25	Sep	1800	24	Sep

Schedule for the NRL P-3 in the next 24 hours;

Event	UTC			Gu	ıam	LT		MRY	LT
Science Brf	1700UTC	24	Sep	0300	25	Sep	1000	24	Sep
Crew Brief	1700UTC	24	Sep	0300	25	Sep	1000	24	Sep
NRL P-3 T/O	2000UTC	24	Sep	0600	25	Sep	1300	24	Sep
p-3 land	0400UTC	25	Sep	1400	25	Sep	2100	24	Sep
Debrief	0500UTC	25	Sep	1500	25	Sep	2200	24	Sep

C-130 requires flight tracks 5 or more hours before take off and a go/no go decision 3.5 hours before launch. Preflight science briefing will be 3 hours in advance of each aircraft departure. Preflight operational brief will be two hours in advance of departure of each aircraft.

Driftsonde operations continue. Flight #13 is operational and is located at, 16.8N, 163.5E, at 19.9km altitude, Flight #14 is operational and is located at 20.5N, 171.0E, at 21.6km altitude, Flight #15 is operational and is located at 18.9N, 170.4W, at 27.1km altitude. Flight #16 was launched at 1557UTC, 23 Sept.

The Daily Planning Meeting will be at the regular time:

DPM 2300UTC 24 Sept 0900 25 Sept 1600 24 Sept

SCIENTIFIC OBJECTIVE(S):

Structure change in TCS-047 southwest of Guam

MISSION PLANS:

PRIMARY MISSION:

RAINEX Weather Discussion

For Research Planning Purpose Only

Date(UTC): 2005/09/19 11:16

Author: Derek Ortt

Submitted at(UTC): 2005/09/19 11:22

Review of Yesterday's Forecast:

DAY 1 Update:

intensifying and the initial intensity is now set at 50 KT. Rita has convection firing and becoming better organized over the last several hours. Rita is under very light southerly shear from the upper low over Cuba. However, this upper low is weakening and retrograting eastward, therfore Rita will be in a low shear environment with very warm SSTs. Intensity guidance is much higher than 12 and 18Z. SHIPS brings Rita to a hurricane in 24 h, the GFD models in 36 h. Therafter the GFD models make Rita a major hurricane in the Gulf. Due to the rapid development of Rita, this forecast is a above the guidance in the short term and follows the SHIPS and GFDL model in the lon term.

Recon reports and satellite imagery suggest that Rita is

Rita is now moving NW near 8 mph, this motion is expected through 12-24 hours followed by a westward and poissible south of west motion once the ridge over the SE U.S. steers Rita. This track forecast is slightly right of the previous one bringing Rita into the Florida Keys in 36-48 hours.

Initial (0000 UTC): 22.7N 72.9W 50KT

12 Hour: 23.6N 74.5W 60KT

24 Hour: 24.5N 76.5W 70KT

36 Hour: 24.8N 81.0W 90KT

72 Hour: 24.7N 85.5W 100KT

USE WITH EXTREME CAUTION AS FOLLOWING IS SUBJECT TO LARGE ERROR
96 Hour: 24.9N 91.0W 100KT

120 Hour: 26.0N 95.0W 100KT

Next Forecast: 1500 UTC

Forecaster: Cangialosi

Since the writing of this forecast, Rita has maintained 50KT intensity, though recent satellite imageyr is showing signs of some further intensification. The track has remained due west.

Last ngiht's NW motion was likely center reformations closer to

TPARC_2008 Facilities Status Report

Date of report(UTC): 2008/10/03 22:20 Author of report: Dick Dirks Submitted at(UTC): 2008/10/03 22:22

OVERVIEW:

P-3 is operational. Wind lidar down, possibly up 5 Oct.

Falcon flight operations were completed yesterday. C-130 flight operations have been completed. Driftsonde operations have been completed.

FACILITY STATUS

= up; = provisional; = down; = no rep	ort
1. NRL P-3 (Remaining flight hrs: ~20)	Comment: last flight day 5 Oct.
a. ELDORA Radar	Comment:
b. ONR Wind Lidar	Comment: power supply problem, repairs underway
c. Dropsonde System	Comment:
d. Data System	Comment:
e. Communications	Comment:
2. USAF C-130 (Remaining flight hrs:)	Comment: Flight operations completed
a. Dropsonde System	Comment:
b. Data System	Comment:
c. Communications	Comment:
d. Radar Recording	Comment:
e. AXBT System	Comment:
3. DLR(D-CMET) Falcon (Remaining flight hrs:) Comment: Flight operations completed
a. Water Vapor Lidar	Comment:
b. Doppler Wind Lidar	Comment:
c. Dropsonde System	Comment:
d. Data System	Comment:
e. Communications	Comment:
4. DOTSTAR (Remaining flight hrs: ~4)	Comment:
a. Dropsonde System	Comment:
5 Duitte and One actions	Comments All connections have been commisted
5. Driftsonde Operations	Comment: All operations have been completed,
a. Dropsonde System	Comment:
b. Gondola	Comment:
c. Launch Site	Comment:
6. Operations Centers	Comment: All operational
a. Monterey	Comment:

Mission Scientist Report, RICO, King Air Flight January 21st, 2005 UW King Air Flight Scientist: Stevens



Figure 1: Images showing cloud field during flight.

General cloud characteristics: The cloud field was rather suppressed with patches of humulus and patches of clear, with tops rarely developing above 4000'. During the day a magnificent tail developed west of Barbuda. This tail had a tremendous radar projection, but faded by the time we worked it, only to redevelop somewhat after we left. Drop concentrations were generally light, near 50 or 75 cm⁻³.

General Comments: The King Air was the only aircraft in the area as the BAE flew well to the north on this day in search of deeper clouds. The intial plan was to fly along and cross wind segments near the ship for estimating momentum fluxes by fields of shallow cumulus, following a line suggested by Peggy LeMone. Winds proved rather light, as did the shear and cloud field. Indeed echoes were so little in evidence we often turned off the radar, and did not fly legs over the top of the cloud field for which the dual Doppler was desired. Later in the flight we flew a tail pattern which sampled a dissipating tail west of Barbuda, and the period before its subsequent redevelopment.

Overview of Flight Pattern: The momentum patterns were to consist of stacks of four to five legs, along and across the shear. We attempted to coordinate these with the ships heading, and after some initial adjustment settled on a direction. The patterns generally included two levels in the subcloud



Catalog Home

Daily Reports

Operational Products Model/Forecast Products

Research Products Missions

Tools & Links

Catalog Tools

- Report Generation Forms
 (password needed to access)
- Upload documents and images (password needed to access)

Catalog Information

Field Catalog Users Guide

Project Information

TPARC Project Homepage

Chat Information

- X-chat instant access
- Chat Room Guidelines
- Chat Client Configuration Instructions
- Primer-Everything you need to know about CHAT

Driftsonde Movies

Launch of Flight #15

Deployment Development

Data Services

Contact Information

TPARC 2008 Operations Center

Operations: 831-656-3569

Operations Coordinator: (303) 818-9400 DriftSonde Operations: 831-656-XXXX

West Pac Coordination Center

TPARC/TCS08 Guam Center (671) 653-0235 and 0236 Guam EOL Coordinator: (671) 689-1468
USAF C-130 Coordinator: (671) 689-1376
USAF (Dave Borsi-Hangar 4)(671) 366-8096
C130 Coord (P Black) (671) 689-1386
C-130 Scientist (D Jorgensen) (671) 878-8036
P3 Science (Dave Raymond) (671) 878-6839
EOL Sys Admin (671) 878-6703
NRL P3 Point of Contact (LCdr Brown) (671) 689-1458

NCAR/EOL Guam Staff Directory (PDF version)

Additional Data Sources

- NRL Tropical Cyclones Page
- NRL T-PARC / TCS-08 Web Site
- NEXSAT Imagery
- LLDN Lightning Maps
- JTWC Page
- COAMPS Model Page
- CIMSS TPARC Satellite Page
- NPS Briefing Web site
- NWS Guam
- JMA TPARC website
- DOTSTAR Web Site
- CHIPS Track and Intensity Forecasts

Operational Model Data Coverage



Resource Usage Summaries | Flight Ops Range Rings

Date (UTC)	DLR Falcon status	Driftsonde status		USAF C130 plan of the day	dlr falcon mission summary	driftsonde operations	facilities status summary	forecast brief	forecast graphic	nrl p-3 mission summary	ops plan of the day	usaf c130 mission summary	weather model verification	weather summary	weather targeting blog
2008/10/30													<u>18:15</u>		
2008/10/05			07:26												
2008/10/04			<u>21:06</u>								<u>00:19</u>		<u>19:44</u>		
2008/10/03			<u>10:31</u>				00:37 22:20	<u>22:23</u>	22:23	<u>22:24</u>	00:42		20:06	<u>20:39</u>	
2008/10/02											<u>00:10</u>		21:22	<u>23:00</u>	<u>15:06</u>
2008/10/01	<u>23:12</u>		<u>23:05</u>		<u>05:25</u>		22:22	<u>22:41</u>	22:42		<u>00:01</u>		22:32	<u>23:00</u>	<u>15:06</u>
Date (UTC)	DLR Falcon status	Driftsonde status	NRL P- 3 status	USAF C130 plan of the day	dlr falcon mission summary	driftsonde operations	facilities status summary	forecast brief	forecast graphic	nrl p-3 mission summary	ops plan of the day	usaf c130 mission summary	weather model verification	weather summary	weather targeting blog
2008/09/30			00:09 23:41				<u>22:43</u>	22:29	22:29		00:03		<u>20:44</u>	19:53 21:29 23:00	<u>14:51</u> <u>15:53</u>
2008/09/29		<u>10:00</u> <u>22:00</u>			03:50 22:20		<u>22:51</u>	<u>22:38</u>	22:39		<u>00:07</u>		<u>20:36</u>	20:48 23:00	<u>15:14</u> <u>15:40</u>
2008/09/28	23:07	10:00 22:00	00:55 23:15		03:10		22:00	22:43 22:47	22:41 22:43 22:46		00:33		<u>21:36</u>	20:50 23:00	13:22 20:55
2008/09/27		10:00 22:00	00:11 06:05				22:57	22:11 22:34 22:56	22:12 22:35 23:00		00:02	02:08	<u>20:56</u>	21:15 23:00	13:29 20:53
2008/09/26	<u>23:30</u>	<u>10:00</u> <u>22:00</u>	00:20	<u>04:15</u>			<u>21:10</u>	22:26 22:34	22:30 22:35	<u>20:08</u>	00:03		20:27	21:14 23:00	11:37 22:30
2008/09/25	07:37 14:33	10:00 22:00	<u>10:18</u>	<u>07:06</u>		<u>17:30</u>	<u>22:14</u>	22:35 22:43	22:37 22:43	22:08	<u>00:11</u>	20:03	<u>20:51</u>	21:10 23:00	14:50 22:27 23:33
2008/09/24		10:00 22:00	00:08	<u>08:16</u>		<u>18:04</u>	22:36	21:47 22:31	21:49 22:33	<u>20:15</u>		<u>17:13</u>	20:02	21:12 23:00	<u>15:10</u> <u>15:34</u> <u>22:00</u>
2008/09/23		10:00 22:00	00:08	00:38		<u>19:56</u>	22:48	22:30 23:58	22:31 22:33 23:58	00:12	00:37 23:50		<u>20:45</u>	20:32 21:28 23:00	14:23 15:08
2008/09/22		10:00 22:00	01:31			<u>19:24</u>	22:20	<u>19:19</u> <u>20:36</u>	18:58 20:35		00:26		<u>19:29</u>	20:47 23:00	13:28 15:26 22:00
2008/09/21	06:21 06:49	10:00 22:00	02:35	<u>12:23</u>		<u>18:55</u>	22:07	<u>17:03</u> <u>21:08</u>	<u>17:02</u> <u>21:08</u>	<u>22:35</u>	00:38		<u>19:53</u>	20:42 20:53 23:00	14:08 14:53
2008/09/20	<u>05:06</u>	10:00 22:00	01:16 23:11	<u>21:53</u>	22:05	<u>19:17</u>	<u>21:55</u>	<u>22:49</u>	22:48	<u>02:35</u>	<u>00:46</u>	<u>01:56</u>	<u>18:57</u>	21:10 23:00	16:22 16:30 22:00
2008/09/19	<u>16:55</u>	10:00 22:00	01:52 09:58	<u>03:34</u>			<u>20:37</u>	22:28 22:46	22:31 22:49	<u>00:15</u>	00:49	00:53	<u>20:06</u>	20:56 23:00	12:03 16:03
2008/09/18		10:00 22:00	00:09 08:38	09:19	03:25 22:35	22:44	22:36	22:39 22:50	22:39 22:50		00:37		<u>19:55</u>	20:46 23:00	<u>13:11</u> <u>15:25</u>
2008/09/17		10:00 22:00	06:37	02:44	03:20	<u>21:09</u>	22:04	22:01 22:34	22:04 22:36	22:39	00:20	22:24	20:28	21:33 23:00	<u>15:02</u> <u>16:05</u>
2008/09/16		10:00 22:00	<u>23:15</u>	03:45		<u>19:31</u>	<u>17:22</u> <u>22:25</u>	15:42 22:14 22:33	15:44 22:13 22:33	20:53	<u>01:01</u>	20:44	<u>20:54</u>	21:22 23:00	<u>13:23</u> <u>15:15</u>
2008/09/15		10:00 22:00	03:03	<u>17:30</u>	<u>21:35</u>		22:32	00:05 21:36 23:05	<u>21:35</u> <u>23:05</u>				<u>20:51</u>	21:17 23:00	<u>14:16</u> <u>15:38</u>

Catalog Reports Operational Model/Forecast Research Missions Tools & Links Data Access Help?

GV (28) #TORERO (22) groundbot Happy chatting. 09:07 Chatting 09:07 +++ gstoss-Boulder set to mode +iwsz JimBresch-mroc
spruce-gv>: volkamer-CR bl observed only 5 of 20 downward pointing minutes - clouds - bl 300m ext 10-5/m no resid aerosols no bl schanot GV Idlers clouds 15 min of clouds from 4-11km annav 09:18 <volkamer_CR>: !replay 10 ATMOS-Speciab 09:18 <groundbot>: incorrect usage, ask for help using 'groundbot: help replay' Becky Bldr 09:18 <volkamer_CR>: !replay10 Bill adsGV 09:21 <schanot GV>: interesting. Wind speed increase and shifting to the North bruce-gv 9:33 <JimBresch-mroc>: schanot_GV, at least the forecast was right about the winds... Presumably the airmass chemical comopostions bruning CR should be different (northerlies 'cleaner' than easterlies). campos cr 09:36 <schanot_GV>: JimBresch-mroc, nothing obvious in CO so far DaveR-RAF 09:37 <schanot_GV>: wind shift occurred pretty much at the equator dd montzka-bldr ffl-Bldr 09:39 <volkamer CR>: schanot GV: we climbed out of the terrestrial plume with our ascend to FL400 groundbot 09:39 <volkamer CR>: There was a drop in CO of about 40ppb gstoss-Boulder 09:39 <JimBresch-mroc>: When you descend you will enter easterlies again. Hills G-V 09:46 <schanot GV>: roger hsrl 09:48 <schanot GV>: light chop hsrl <JimBresch-mroc>: As the stratiform clouds to your south dissipate, low-topped convection is developing. WP3 is mostly clear, but south Jose OpsCenter of there is developing convection. JScannell-FL 09:54 <schanot GV>; JimBresch-mroc, roger. all still looks like small low stuff in target area. Three MBL legs all below cloud base SamHall Denver 09:55 < JimBresch-mroc>: OK, the area north and east of the ship is mostly clear. TomBaltzer-RAF 09:56 <schanot GV>: roger, any ship reports on the sfc winds? volkamer CR 09:57 < JimBresch-mroc>: The Ka'l is reporting 150 @ 7 kts 09:58 <schanot GV>: roger 10:00 < JimBresch-mroc>: A pleasant 82 F with SST of 81 F. <JimBresch-mroc>: schanot_GV, unfortunatley, it looks like all the stratiform cloud will be gone by the time you get to WP4. I'd like to know more about it such as altitude, depth - on satellite it looks like a liquid cloud. 10:09 <schanot GV>: started descent to FL280 as part of Module 1 10:09 <schanot GV>: will be descending thru some straus 10:10 <schanot GV>: stratus 10:11 < JimBresch-mroc>: A jump in CO with the wind shift in the descent... 10:11 <schanot_GV>: tops of stratus 2.0 km 10:11 <schanot GV>: right here 10:12 <schanot GV>: you're right we may be past it prior to the next descent below 280 10:12 <JimBresch-mroc>: Actually, the current stratus is a different type of cloud than the one I was talking about. 10:13 < JimBresch-mroc>: The latest MC vis shows the light gray stratus right around WP4. 10:13 <schanot GV>: good call on wind shift. CO in a cal at start of descent, not real data yet 10:14 <schanot_GV>: my bad. wasn't watching for that. I will cancel all CO cals during the MBL legs

The Field Catalog is a Real-time Decision Making Tool . .



Available Operational Products for 2010/05/28 UTC

Previous Date(UTC) Choose Date(UTC) Next Date(UTC)

Satellite Products

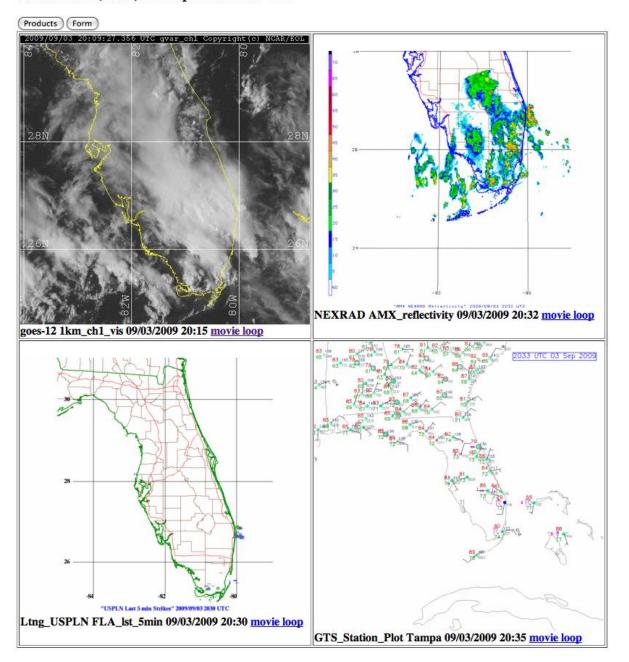
							_	alc	IIIC	PIOC															
Product											28	Ma	y 20	10											88
Times(UTC)	00 @	01 @	02 @	03 @	04 @	05 @	06 @	07 @	08 @	09 @	10 @	11 @	12 @	13 •	14	15 @	16 @	17 •	18 @	19 @	20 @	21 @	22 @	23 @	₽
goes-13																									
4km_ch1_vis 🗟	0015 0045	0102 0115 0132 0145	0202 0215 0232 0245	0315 0332						0932 0945	1002 1015 1032 1045	1102 1115 1132 1145	1215 1232 1245	1302 1315 1332 1345	1402 1415 1432 1445	1515 1545	1602 1615 1632 1645	1702 1715 1732 1745	1815 1832 1845	1902 1915 1932 1945	2002 2015 2032 2045	2115 2132 2145	2202 2215 2232 2245	2302 2315 2332 2345	90 Mil
4km_ch3_water_vapor ፟	0015 0045	0102 0115 0132 0145	0202 0215 0232 0245	0315 0332 0345	0402 0415 0432 0445	0502 0515 0532 0545	0615 0632 0645	0702 0715 0732 0745	0802 0815 0832 0845	0915 0932 0945	1002 1015 1032 1045	1102 1115 1132 1145	1215 1232 1245	1315 1332	1402 1415 1432 1445	1515 1545	1615 1632	1702 1715 1732 1745	1815 1832 1845	1902 1915 1932 1945	2002 2015 2032 2045	2115 2132 2145	2232	2302 2315 2332 2345	90 M
4km_ch4_thermal-IR	0015 0045	0102 0115 0132 0145	0202 0215 0232 0245	0315 0332 0345	0402 0415 0432 0445	0502 0515 0532 0545	0615 0632 0645	0702 0715 0732 0745	0802 0815 0832 0845	0915 0932 0945		1115 1132	1215 1232 1245	1315 1332	1402 1415 1432 1445	1545	1602 1615 1632 1645	1715 1732	1815 1832 1845	1902 1915 1932 1945	2002 2015 2032 2045	2115 2132 2145	2232	2302 2315 2332 2345	00 M
northeast_1km_ch1_vis		0102 0115 0132 0145									1032 1045	1102 1115 1132 1145	1215 1232 1245	1315 1332	1402 1415 1432 1445	1545	1602 1615 1632 1645	1732	1815 1832 1845	1902 1915 1932 1945	2002 2015 2032 2045	2115 2132 2145	2202 2215 2232 2245	2302 2315 2332 2345	90 M
northwest_1km_ch1_vis	0015 0045	0102 0115 0132 0145	0202 0215 0232								1045	1102 1115 1132 1145	1215 1232 1245	1315 1332	1402 1415 1432 1445	1515 1545	1602 1615 1632 1645	1732	1815 1832 1845	1902 1915 1932 1945	2002 2015 2032 2045	2115 2132 2145	2202 2215 2232 2245	2302 2315 2332 2345	90
southeast_1km_ch1_vis 🗟	0015 0045	0102 0115 0132 0145									1045	1102 1115 1132 1145	1215 1232 1245	1315 1332	1402 1415 1432 1445	1515 1545	1602 1615 1632 1645	1702 1715 1732 1745	1815 1832 1845	1902 1915 1932 1945	2002 2015 2032 2045	2115 2132 2145	2232	2302 2315 2332 2345	90 M
southwest_1km_ch1_vis	0015	0102 0115 0132 0145	0202 0215									1115 1132 1145	1232	1315 1332	1402 1415 1432 1445	1515 1545	1602 1615 1632 1645	1702 1715 1732 1745	1815 1832 1845	1902 1915 1932 1945	2002 2015 2032 2045	2115 2132 2145	2202 2215 2232 2245	2302 2315 2332 2345	

Upper Air Products

Product											28	May	/ 20	10											00
Times(UTC)	00 @	01 @	02 @	03 @	04 @	05 @	06 @	07 @			10 @	11 @	12	13		15 @	16 •	17 @	18 @	19 •	20 @	21 @	22 @	23	2
Constant_Pressure (N	constant_Pressure (NCAR/RAP Upper Air)																								
200_mb_chart	0000												1200												00 HES
250_mb_chart [™]	0000												1200												00 HE3
300_mb_chart	0000												1200												00 HE3
500_mb_chart 🔕	0000												1200												00 HES
700_mb_chart 🔕	0000												1200											П	20
850_mb_chart 🔕	0000			П									1200											П	90 HES
925_mb_chart 🔕	0000			П									1200											П	90 HES
Profiler (Interactive Site	Ма	<u>p</u> <u>N</u>	OA	A Pr	ofile	r Pr	odu	cts)																	
Conway_MO 🔕	0000	0100	0200	0300	0400	0500	0600	0700	0800	0900	1000	1100	1200	1300	1400	1500	1600	1700	1800	1900	2000	2100	2200	2300	20
Dequeen_AR	0000	0100	0200	0300	0400	0500	0600	0700	0800	0900	1000	1100	1200	1300	1400	1500	1600	1700	1800	1900	2000	2100	2200	2300	20
Fairbury_NE	0000	0100	0200	0300	0400	0500	0600	0700	0800	0900	1000	1100	1200	1300	1400	1500	1600	1700	1800	1900	2000	2100	2200	2300	20
Granada_CO 🔕	0000	0100	0200	0300	0400	0500	0600	0700	0800	0900	1000	1100	1200	1300	1400	1500	1600	1700	1800	1900	2000	2100	2200	2300	20 RES
Haskell_OK 🔕	0000	0100	0200	0300	0400	0500	0600	0700	0800	0900	1000	1100	1200	1300	1400	1500	1600	1700	1800	1900	2000	2100	2200	2300	20
Haviland_KS 🔕	0000	0100	0200	0300	0400	0500	0600	0700	0800	0900	1000	1100	1200	1300	1400	1500	1600	1700	1800	1900	2000	2100	2200	2300	PES N
Hillsboro_KS 🔕	0000	0100	0200	0300	0400	0500	0600	0700	0800	0900	1000	1100	1200	1300	1400	1500	1600	1700	1800	1900	2000	2100	2200	2300	200 PES
Jayton_TX 🔕	0000	0100	0200	0300	0400	0500	0600	0700	0800	0900	1000	1100	1200	1300	1400	1500	1600	1700	1800	1900	2000	2100	2200	2300	0 0 HES
Lamont OK 🔕	0000	0100	0200	0300	0400	0500	0600	0700	0800	0900	1000	1100	1200	1300	1400	1500	1600	1700	1800	1900	2000	2100	2200	2300	20

ADELE_SPRITE 4 panel display

Current time (GMT): Fri Sep 11 15:55:47 2009



Low Bandwidth Interface

DYNAMO Operational products

Go to: report ops model research tools and links forums



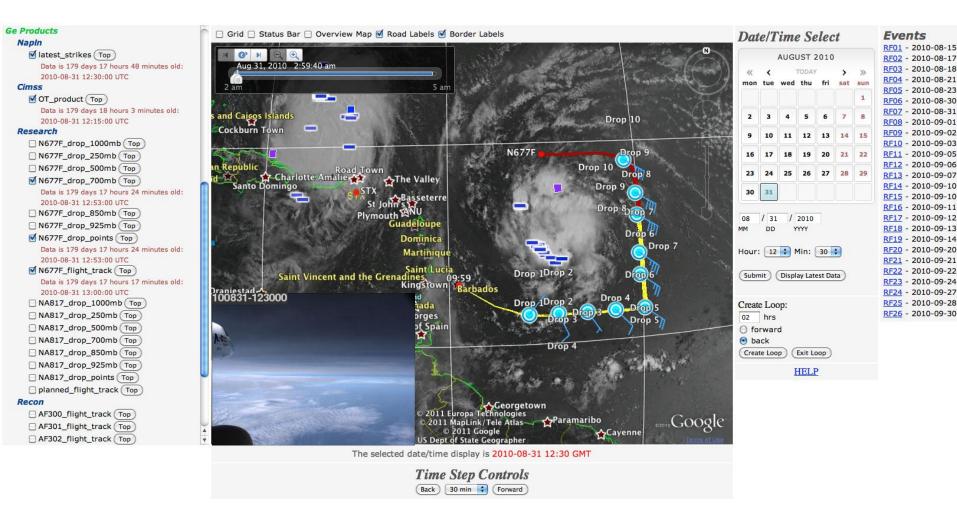
Marsupial Guidance Forecast Products

Forecast	25	Se _l	20	08	26	Se	p 20	08	27	' Se _l	20	08	28 Sep	2008	
Times(UTC)	00	06	12	18	00	06	12	18	00	06	12	18	00	12	20
MTM_ECMWF - Analysis and F	ore	cast	fron	n 20	08/0	9/25	00:0	0 U	TC (The	Mars	upia	l Parac	ligm)	
TCS048_71mb_hovmoller	000hr														
TCS048_850mb_hovmoller	000hr														
TCS048_925mb_hovmoller	000hr														
TCS048_SH	000hr	006hr	012hr	018hr	024hr	030hr	036hr	042hr	048hr	054hr	060hr	066hr	072hr		00 ME
TCS048_okubo_weiss	000hr	006hr	012hr	018hr	024hr	030hr	036hr	042hr	048hr	054hr	060hr	066hr	072hr		20
TCS048_relative_vorticity	000hr	006hr	012hr	018hr	024hr	030hr	036hr	042hr	048hr	054hr	060hr	066hr	072hr		00 ME
TCS048_vertical_cross_section	000hr	006hr	012hr	018hr	024hr	030hr	036hr	042hr	048hr	054hr	060hr	066hr	072hr		20
MTM_GFS - Analysis and Fore	cast	fro	n 20	08/0	9/25	12:0	00 U	TC (The	Mars	supia	al Pa	radigm)	
TCS048_700mb_hovmoller			000hr												
TCS048_850mb_hovmoller			000hr												
TCS048_925mb_hovmoller			000hr												
TCS048_TPW			000hr	006hr	012hr	018hr	024hr	030hr	036hr	042hr	048hr		060hr	072hr	20
TCS048_okubo_weiss			000hr	006hr	012hr	018hr	024hr	030hr	036hr	042hr	048hr		060hr	072hr	20
TCS048_relative_vorticity			000hr	006hr	012hr	018hr	024hr	030hr	036hr	042hr	048hr		060hr	072hr	20
TCS048_vertical_cross_section			000hr	006hr	012hr	018hr	024hr	030hr	036hr	042hr	048hr		060hr	072hr	20
MTM_NOGAPS - Analysis and	For	ecas	t fro	m 2	008/	09/2	5 00	:00 L	JTC	(The	Ma	rsupi	al Para	digm)	
TCS048_700mb_hovmoller	000hr														
TCS048_850mb_hovmoller	000hr														
TCS048_925mb_hovmoller	000hr														
TCS048_RH	000hr	006hr	012hr	018hr	024hr	030hr	036hr	042hr	048hr	054hr	060hr	066hr	072hr		20
TCS048_okubo_weiss	000hr	006hr	012hr	018hr	024hr	030hr	036hr	042hr	048hr	054hr	060hr	066hr	072hr		20
TCS048_relative_vorticity	000hr	006hr	012hr	018hr	024hr	030hr	036hr	042hr	048hr	054hr	060hr	066hr	072hr		22
TCS048_vertical_cross_section	000hr	006hr	012hr	018hr	024hr	030hr	036hr	042hr	048hr	054hr	060hr	066hr	072hr		22
Forecast	00	06	12	18	00	06	12	18	00	06	12	18	00	12	
Times(UTC)	25	Se	20	08	26	Se	p 20	08	27	' Se	20	08	28 Sep	2008	

NRL COAMPS TC Tropical Cyclone Forecast Products

Forecast					p 200								200								p 20							2008		
Times(UTC)	00	03	06	09	12	15	18	21	00	03	06	09	12	15	18	21	00	03	06	09	12	15	18	21	00	03	06	09 1	2	20
COAMPS_TC - Analysis and																														
19W_10m_winds_grid3	000hr	003hr	006hr	009hr	012hr	015hr	018hr	021hr	024hr	027hr	030hr	033hr	036hr	039hr	042hr	045hr	048hr	051hr	054hr	057hr	060hr	063hr	066hr	069hr	072hr					90 ME
19W_1kmradref_grid3		003hr	006hr	009hr	012hr	015hr	018hr	021hr	024hr	027hr	030hr	033hr	036hr	039hr	042hr	045hr	048hr	051hr	054hr	057hr	060hr	063hr	066hr	069hr	072hr					90 ME
19W_850windsandvort_grid1	000hr	003hr	006hr	009hr	012hr	015hr	018hr	021hr	024hr	027hr	030hr	033hr	036hr	039hr	042hr	045hr	048hr	051hr	054hr	057hr	060hr	063hr	066hr	069hr	072hr					
19W_Forecast_Track	0000hr																													
19W_slp_grid1	000hr	003hr	006hr	009hr	012hr	015hr	018hr	021hr	024hr	027hr	030hr	033hr	036hr	039hr	042hr	045hr	048hr	051hr	054hr	057hr	060hr	063hr	066hr	069hr	072hr					
19W_slp_grid3	000hr	003hr	006hr	009hr	012hr	015hr	018hr	021hr	024hr	027hr	030hr	033hr	036hr	039hr	042hr	045hr	048hr	051hr	054hr	057hr	060hr	063hr	066hr	069hr	072hr					90 M
COAMPS_TC - Analysis and	COAMPS_TC - Analysis and Forecast from 2008/09/25 12:00 UTC																													

Catalog Earth

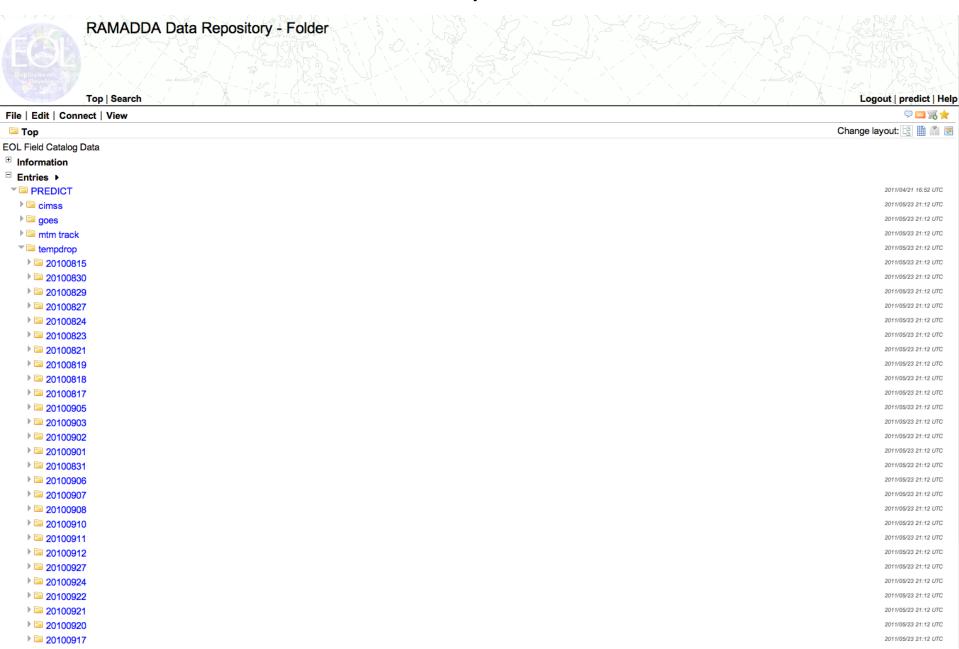


The Field Catalog is a Post Analysis Tool . . .

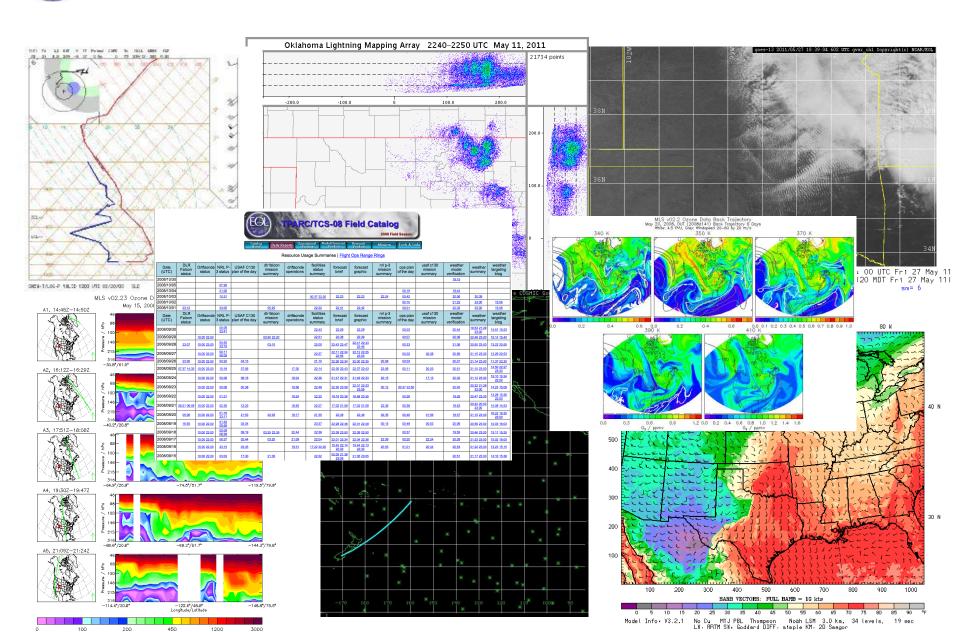


Flight	Date	System	Operations Area	Maximum Intensity During System Lifetime	Catalog Products	GV Dropsonde kmls	DC8 Dropsonde kmls	Flight Summary	Notes
RF01	Aug 15	Disturbance	Western Atlantic	Disturbance	Operational Model Research	Points 1000mb Winds 925mb Winds 850mb Winds 700mb Winds 500mb Winds 250mb Winds		Mission Scientist Summary Science Director Summary	Shakedown/Investigation of stalled frontal boundary and upper tropospheric shear line in the vicinity of the Bahamas.
RF02	Aug 17	PGI27L	Caribbean	Disturbance	Operational Model Research	Points 1000mb Winds 925mb Winds 850mb Winds 700mb Winds 500mb Winds 250mb Winds		Mission Scientist Summary Science Director Summary	First mission into PGI27L which had only recently begun to develop deep convection.
RF03	Aug 18	PGI27L	Caribbean	Disturbance	Operational Model Research	Points 1000mb Winds 925mb Winds 850mb Winds 700mb Winds 500mb Winds 250mb Winds		Mission Scientist Summary Science Director Summary	Second mission into PGI27L during which a large MCS developed in the northeastern part of the flight region.
RF04	Aug 21	PGI30L	Central Atlantic	Disturbance	Operational Model Research	Points 1000mb Winds 925mb Winds 850mb Winds 700mb Winds 500mb Winds 500mb Winds 500mb Winds		Mission Scientist Summary Science Director Summary	First mission into PGI30L with weak convective activity. A small area of moderate convection was sampled in the northeastern corner of the lawnmower pattern. Dropsonde data became progressively noiser as flight went on.

Preliminary Data Access

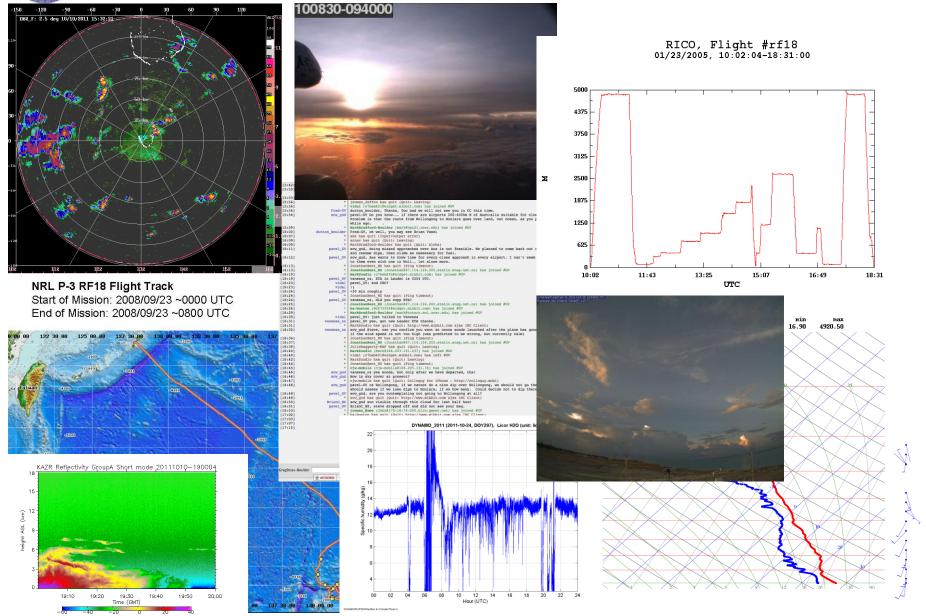


FIELD CATALOG SAMPLE PRODUCTS





SAMPLE RESEARCH PRODUCTS



Next Steps:

- With input from project participants, develop a prioritized list of operational and model products needed in the field.
 - 1. What is needed for real-time decision making/situational awareness?
 - 2. What are the important products/data that need to be captured to document the conditions in which you sampled?
- Develop a list of research products that are expected to be uploaded from the field.
 - 1. What products/preliminary datasets can you send to the catalog?
 - 2. What are the formats of these data?
- Do you have any special requirements for real-time data support during the campaign?



